

FIGURE G-1
Short-list Option S1 (1 groyne along Frontage C – East Beach)




FIGURE G-2
Short-list Option S1 (Sensitivity Test 4: 2 groynes along Frontage C – East Beach)




FIGURE G-3
Short-list Option S2 (1 groyne along Frontage C – East Beach)




FIGURE G-4
Short-list Option S2 (Sensitivity Test 4: 2 groynes along Frontage C – East Beach)




FIGURE G-5
Short-list Option S3 (1 groyne along Frontage C – East Beach)




FIGURE G-6
Short-list Option S3 (Sensitivity Test 4: 2 groynes along Frontage C – East Beach)




FIGURE G-7
Short-list Option S4 – Illustration of how a shore-parallel offshore breakwaters layout could look (basis of core option appraisal)




FIGURE G-8

Sensitivity Test 5 – Illustration of how a more oblique angled offshore breakwaters layout could look (variation on short-list options S4)

